Properties at direct risk of flooding

Flood zone 2

Flood zone 3

Groundwater

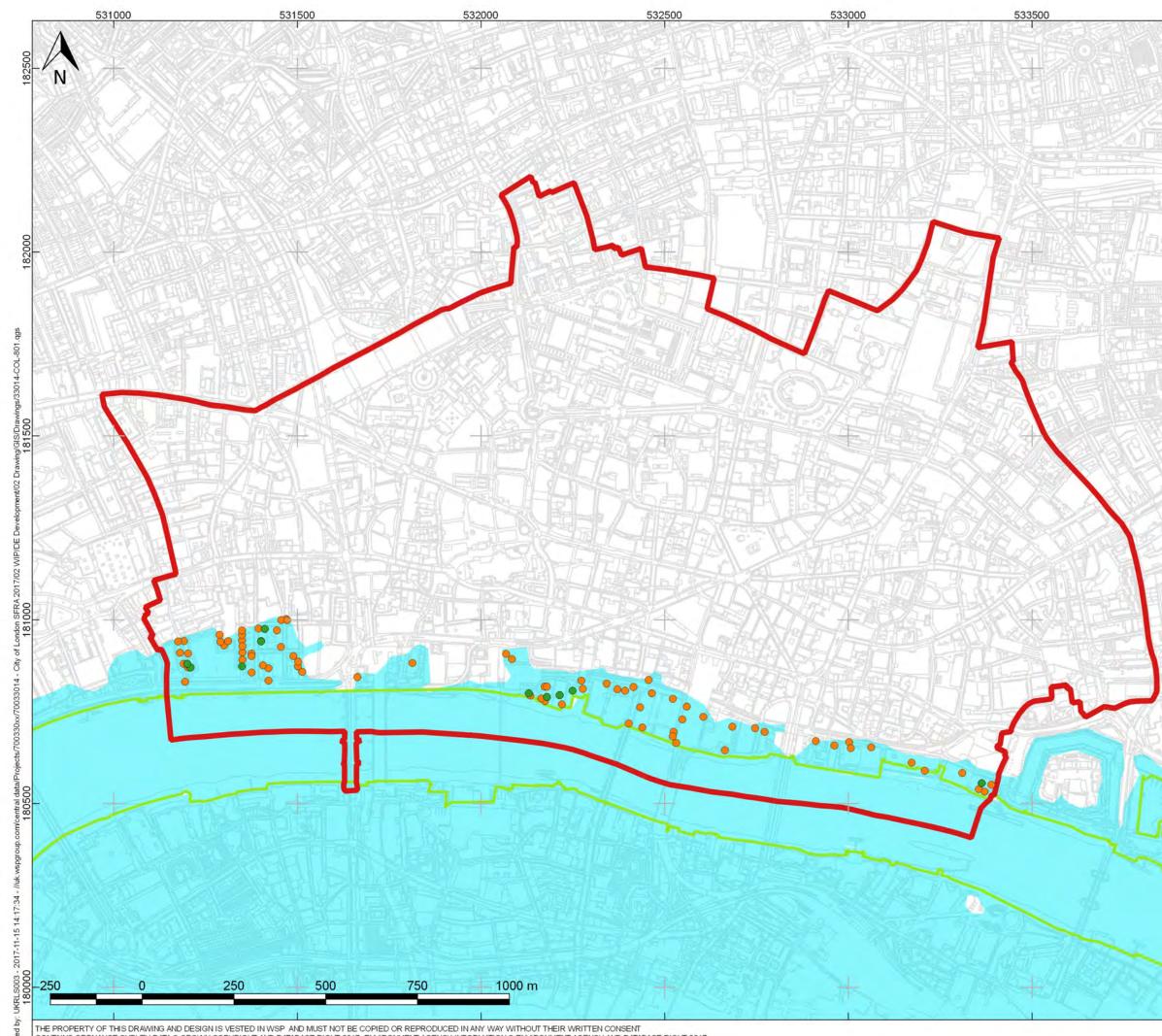
1 in 30 annual probability surface water

1 in 100 annual probability surface water

Tidal breach 2005

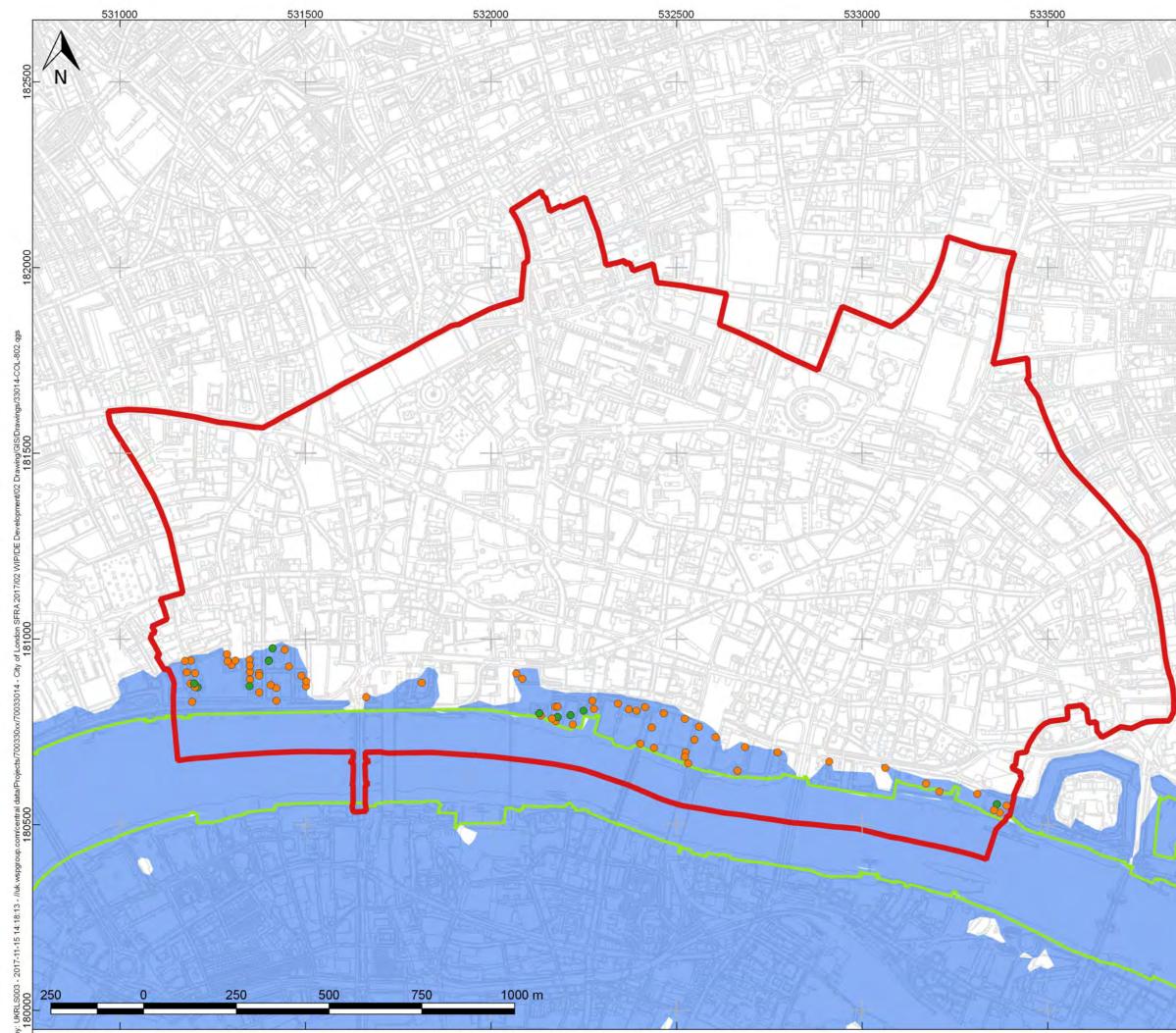
Tidal breach 2100

Heritage assets within the City Flood Risk Area



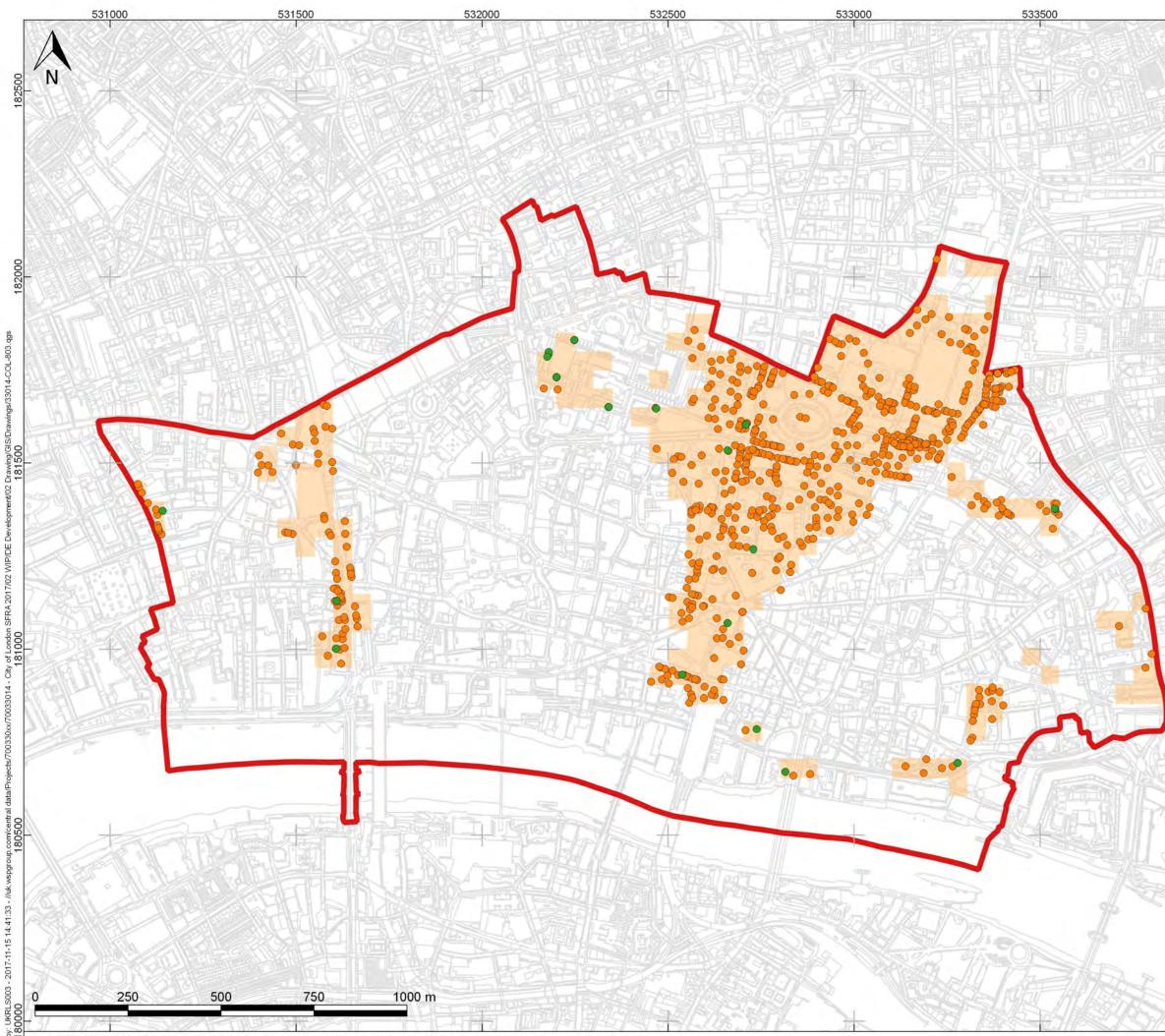
THE PROPERTY OF THIS DRAWING AND DESIGN IS VESTED IN WSP. AND MUST NOT BE COPIED OR REPRODUCED IN ANY WAY WITHOUT THEIR WRITTEN CONSENT CONTAINS ORDINANCE SURVEY DATA © CROWN COPYRIGHT AND DATABASE RIGHT 2017, ENVIRONMENT AGENCY INFORMATION © ENVIRONMENT AGENCY AND DATABASE RIGHT 2017 BRITISH GEOLOGICAL SURVEY MATERIALS © NERC 2017

534000					
A HERE	KEY:				
		, of I	ondon Doundon		
			ondon Boundary Flood Defences		
			one 2 Extent		
	Propertie				
I State		siden			
LOE			sidential		
EN IN			ts represent sin	ale buildir	nas
	rather th	nan in f flats	ndividual resider s multiple flats a	ntial units.	In
ASTR					
3 CAL					
and the second					
	A 15/11/17	RS	FOR INFORMATION		RS BV
XX		DRW	DESCRIPTION		CHK APP
	STATUS:				
S. GIALE	FO	RIN	FORMATION	NONLY	
			wsp		ń,
SEP -		Basing Tel:	oatten House, Basin istoke, HANTS, RG : +44 (0) 1256 318	21 4HJ 800	
		ra	x: +44 (0) 1256 318		
	CLIENT:		5 3.00 3.0	ka bat	
	CITY O	FLO	ONDON COR	PORAT	ION
SHE	ARCHITECT:				
SE					
	PROJECT:	017		0.11	
m	ST		TY OF LOND EGIC FLOO		
			SSESSMEN		
~	TITLE:				
5			ES AT DIRE(NG - FLOOD		
	DRAWN:		CHECKED:	APPROVED:	
		-			
1+-	QGIS FILE: 33014-COL-80	1.qas	SCALE @A3: 1:10.000	DATE: 15/11	/17
\sum +-	QGIS FILE: 33014-COL-80 ⁻ PROJECT No:	1.qgs	SCALE @A3: 1:10,000 DRAWING No:	DATE: 15/11	/17 REV:



THE PROPERTY OF THIS DRAWING AND DESIGN IS VESTED IN WSP AND MUST NOT BE COPIED OR REPRODUCED IN ANY WAY WITHOUT THEIR WRITTEN CONSENT CONTAINS ORDNANCE SURVEY DATA® CROWN COPYRIGHT AND DATABASE RIGHT 2017, ENVIRONMENT AGENCY INFORMATION ® ENVIRONMENT AGENCY AND DATABASE RIGHT 2017 BRITISH GEOLOGICAL SURVEY MATERIALS © NERC 2017

534000			
Philip	KEY:		
	City of L	ondon Boundary	
	Existing	Flood Defences	
	Flood Z	one 3 Extent	
EL.	Properties at I	Risk	
朝空的社	Residen	ntial	
	Non-Re	sidential	
	rather than in	nts represent sing ndividual residen s multiple flats a oint.	tial units. In
	A 15/11/17 RS	FOR INFORMATION	ONLY RS BV
48.0	REV DATE DRW	DESCRIPTION	СНК АРР
	STATUS:		
KAL	FURI	NFORMATION	NUNLY
		1150	
	Basing Te	batten House, Basin gstoke, HANTS, RG2 I: +44 (0) 1256 318 xx: +44 (0) 1256 318	21 4HJ 300
	CLIENT:		
SUR	CITY OF L	ONDON COR	PORATION
	ARCHITECT:	42.17	
20	PROJECT:		
	STRAT	TY OF LOND TEGIC FLOOI ASSESSMEN	D RISK
	TITLE:	1.1.2.1.1.1	10.000
		IES AT DIREC ING - FLOOD	
	FLOOD	ING - FLOOD CHECKED: SCALE @A3:	APPROVED:
	FLOOD	ING - FLOOD	ZONE 3



THE PROPERTY OF THIS DRAWING AND DESIGN IS VESTED IN WSP. AND MUST NOT BE COPIED OR REPRODUCED IN ANY WAY WITHOUT THEIR WRITTEN CONSENT CONTAINS ORDNANCE SURVEY DATA® CROWN COPYRIGHT AND DATABASE RIGHT 2017, ENVIRONMENT AGENCY INFORMATION © ENVIRONMENT AGENCY AND DATABASE RIGHT 2017 BRITISH GEOLOGICAL SURVEY MATERIALS © NERC 2017

534	000

~	-	1	1.	
n.	F	Ŷ		
•	-			

.

City of London Boundary

Permeable Superficial Deposits

Properties at Risk

2015 (ma)
Residential
Residential

Non-Residential

Property points represent single buildings rather than individual residential units. In blocks of flats multiple flats are represented by a single point.

STAT	US:				1.1
REV	DATE	DRW	DESCRIPTION	СНК	APP
А	15/11/17	RS	FOR INFORMATION ONLY	RS	BV

FOR INFORMATION ONLY



Mountbatten House, Basing View, Basingstoke, HANTS, RG21 4HJ Tel: +44 (0) 1256 318 800 Fax: +44 (0) 1256 318 70

CITY OF LONDON CORPORATION

ARCHITECT:

CITY OF LONDON STRATEGIC FLOOD RISK ASSESSMENT

TITLE:

PROPERTIES AT DIRECT RISK OF FLOODING - GROUNDWATER

FLOODING - GROUND

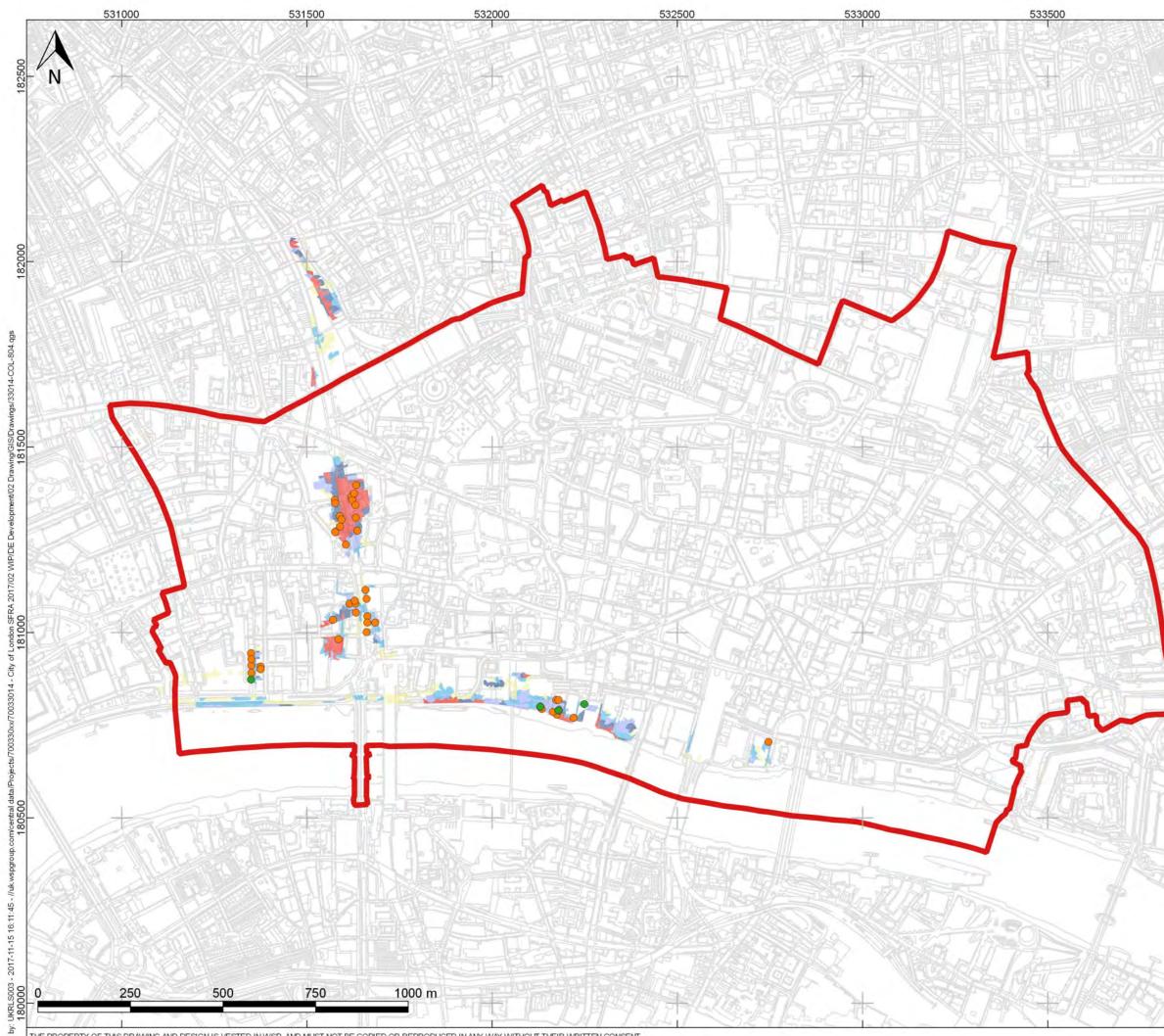
 DRAWN:
 CHECKED:
 APPROVED:

 QGIS FILE:
 SCALE @A3:
 DATE:

 33014-COL-803.qgs
 1:10,000
 15/11/17

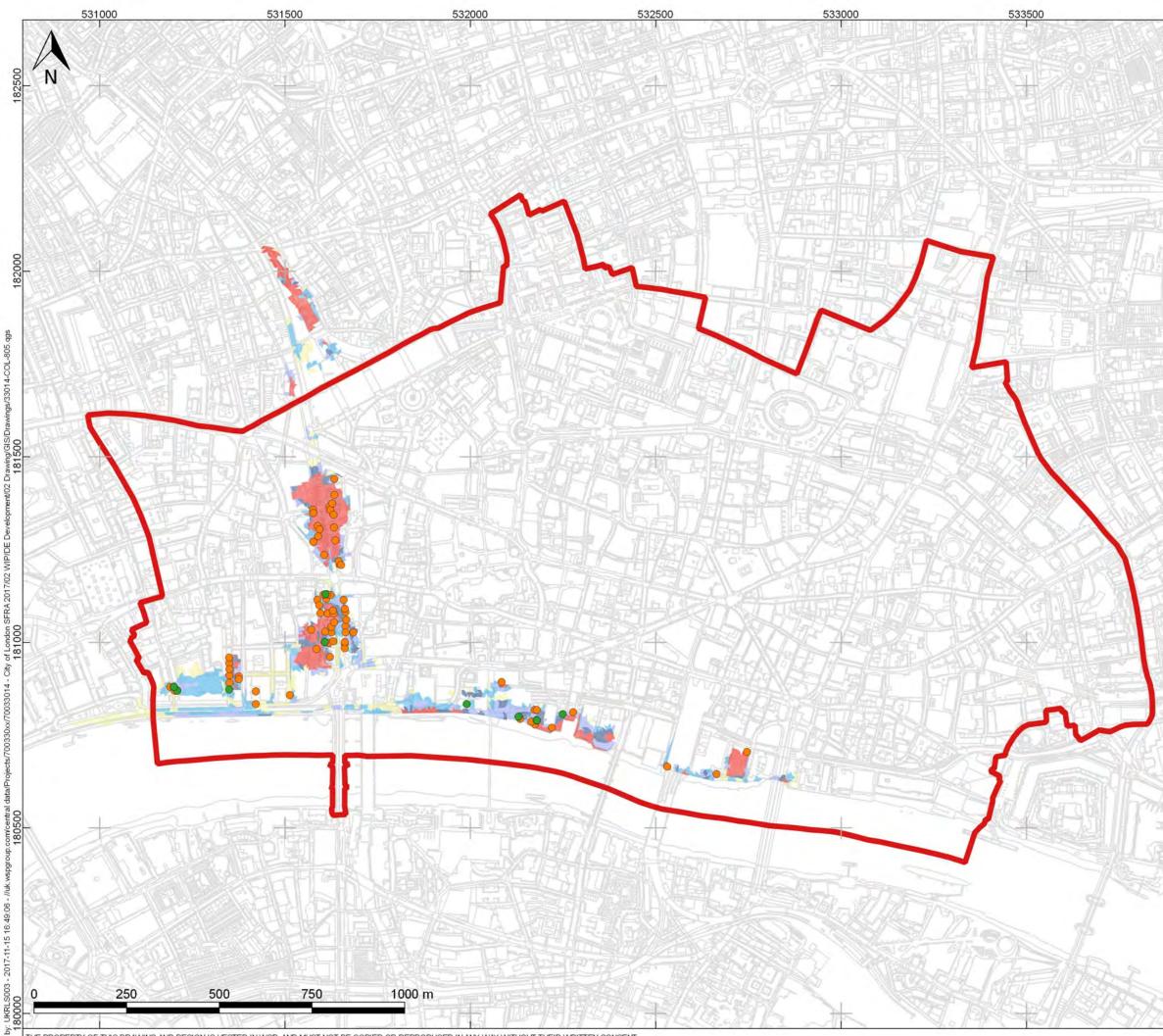
 PROJECT No:
 DRAWING No:
 REV:

 70033014
 33014-COL-803
 A



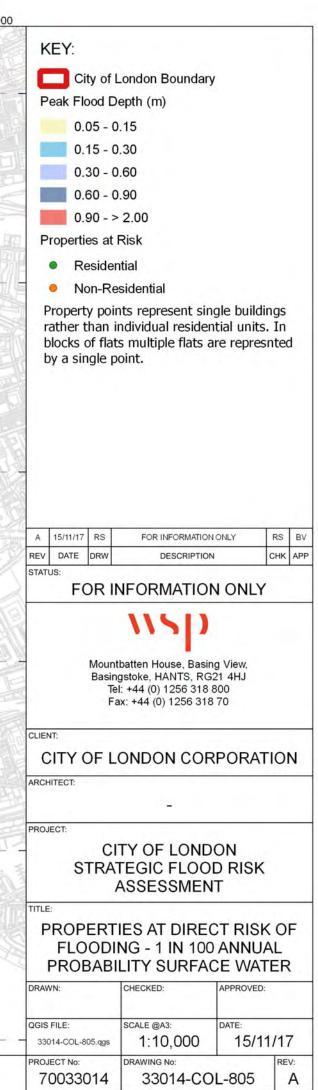
THE PROPERTY OF THIS DRAWING AND DESIGN IS VESTED IN WSP AND MUST NOT BE COPIED OR REPRODUCED IN ANY WAY WITHOUT THEIR WRITTEN CONSENT CONTAINS ORDNANCE SURVEY DATA © CROWN COPYRIGHT AND DATABASE RIGHT 2017, ENVIRONMENT AGENCY INFORMATION © ENVIRONMENT AGENCY AND DATABASE RIGHT 2017 BRITISH GEOLOGICAL SURVEY MATERIALS © NERC 2017

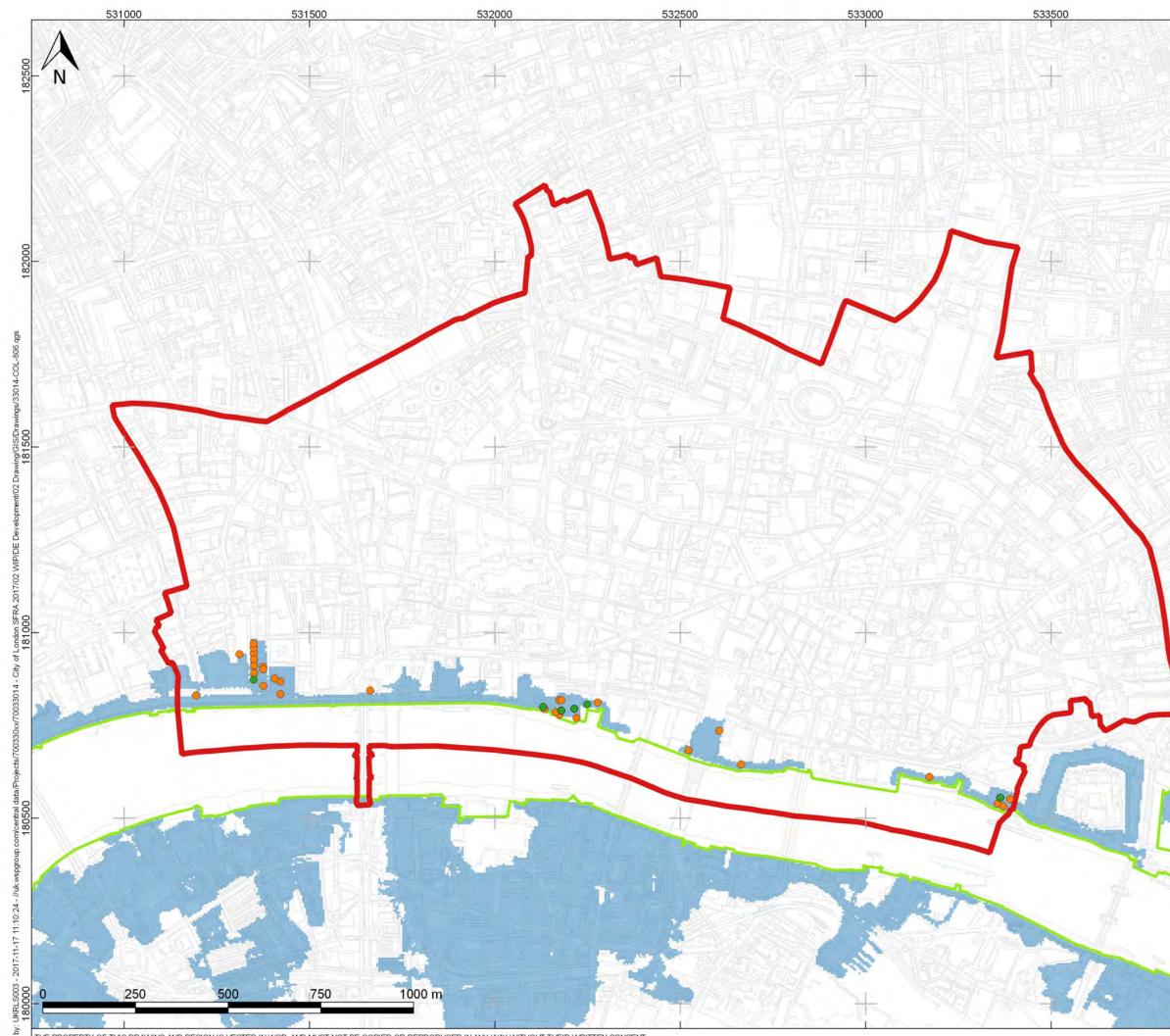
534000)					
朝	ĸ	EY:				
P	r	Cit	v of l	ondon Boundary	/	
	-	-		epth (m)		
11			05 - 0			
F			15 - 0			
	6		30 - 0			
	1	0.6	50 - 0	.90		
2		0.9	90 - >	2.00 m		
10	Ρ	ropertie	es at	Risk		
12		• Re	sider	ntial		
뀨	10	e No	on- Re	esidential		
に見ていた。	r b	ather t	han i of flat	nts represent sin ndividual resider s multiple flats a oint.	ntial units	. In
S.	A	15/11/17	RS	FOR INFORMATION	IONLY	RS BV
y	REV	DATE	DRW	DESCRIPTION	N	СНК АРР
1	STAT			NFORMATIO		,
			Basin Te	batten House, Basir gstoke, HANTS, RG I: +44 (0) 1256 318 ax: +44 (0) 1256 318	21 4HJ 800	
	CLIEN	NT:			÷	
3	C	ITY C	DF L	ONDON COF	RPORAT	FION
ETTE I	ARCH	IITECT:		12010		
	PROJ	ECT:				
T NAME			TRA	TY OF LOND TEGIC FLOO ASSESSMEN	D RISK	
TTXES		ROP	DOD	IES AT DIRE ING - 1 IN 30 LITY SURFA	ANNUA	AL
	DRAV	VN:		CHECKED:	APPROVED	
	QGIS	FILE:	_	SCALE @A3:	DATE:	
_		014-COL-80	04.qgs	1:10,000	15/1	1/17
		ECT No:	014	DRAWING No: 33014-CC	L-804	REV:



THE PROPERTY OF THIS DRAWING AND DESIGN IS VESTED IN WSP. AND MUST NOT BE COPIED OR REPRODUCED IN ANY WAY WITHOUT THEIR WRITTEN CONSENT CONTAINS ORDNANCE SURVEY DATA® CROWN COPYRIGHT AND DATABASE RIGHT 2017, ENVIRONMENT AGENCY INFORMATION © ENVIRONMENT AGENCY AND DATABASE RIGHT 2017 BRITISH GEOLOGICAL SURVEY MATERIALS © NERC 2017

534	000
	1 2 1

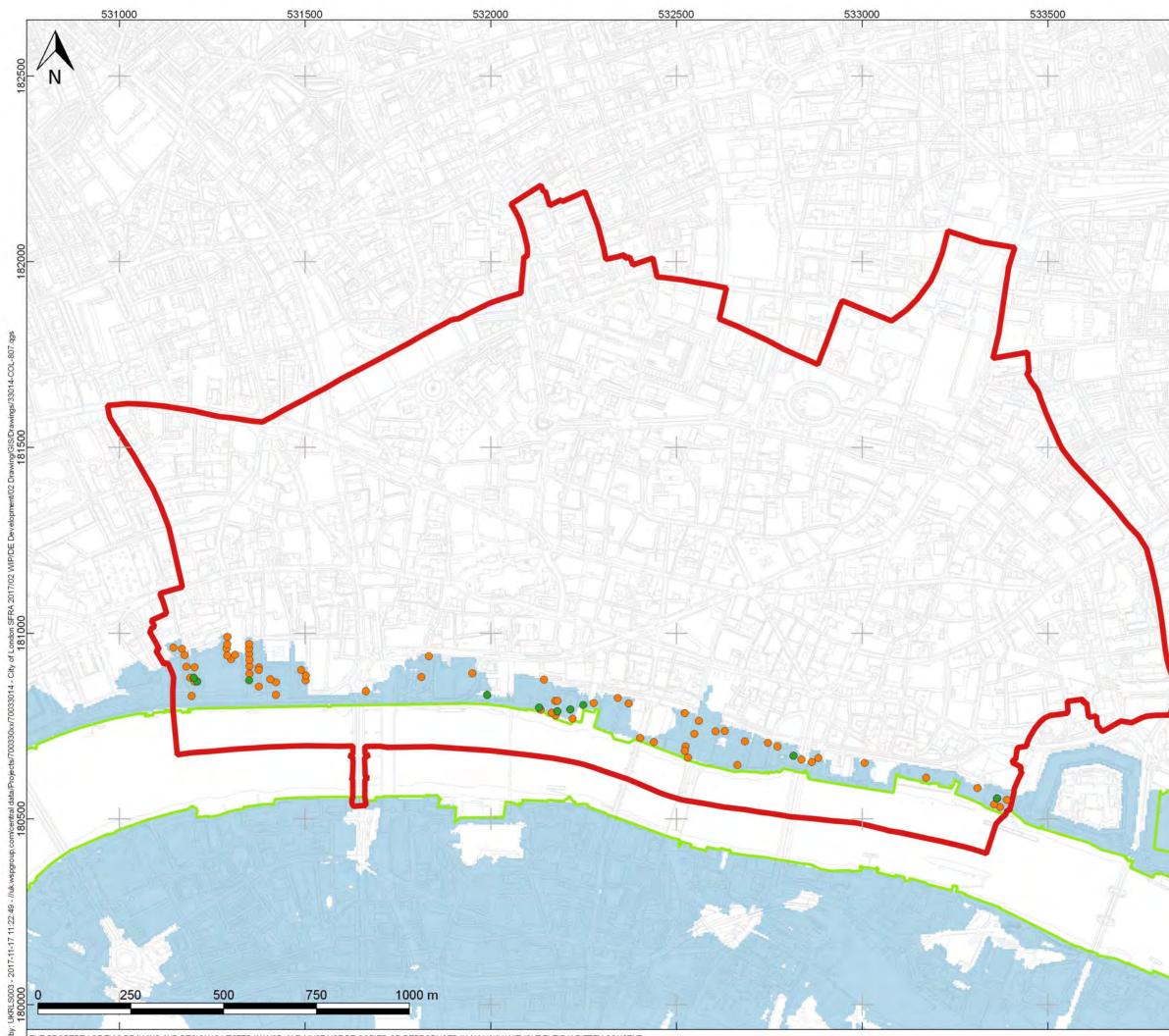




THE PROPERTY OF THIS DRAWING AND DESIGN IS VESTED IN WSP AND MUST NOT BE COPIED OR REPRODUCED IN ANY WAY WITHOUT THEIR WRITTEN CONSENT CONTAINS ORDNANCE SURVEY DATA © CROWN COPYRIGHT AND DATABASE RIGHT 2017, ENVIRONMENT AGENCY INFORMATION © ENVIRONMENT AGENCY AND DATABASE RIGHT 2017 BRITISH GEOLOGICAL SURVEY MATERIALS © NERC 2017

534	000

001000			
	KEY:		
	City of L Existing Max. Flo Properties at R Residen Non-Res Property poin rather than in	tial sidential nts represent sin ndividual resider s multiple flats a	005 Epoch ngle buildings ntial units. In
	A 17/11/17 RS REV DATE DRW STATUS: FOR IN		N СНК АРР
	TOICI		NONEI
	Basing Tel	batten House, Basir gstoke, HANTS, RG I: +44 (0) 1256 318 x: +44 (0) 1256 318	521 4HJ 800
		ONDON COF	
			CF ORATION
	PROJECT:	-	
5	CI STRAT	TY OF LOND FEGIC FLOO ASSESSMEN	D RISK
2		IES AT DIRE G - TIDAL BR	
	DRAWN:	CHECKED:	APPROVED:
+-	QGIS FILE:	SCALE @A3:	DATE: 17/11/17
Si	33014-COL-806.qgs PROJECT No: 70033014	1:10,000 DRAWING No: 33014-CC	REV:
	10000014	00014-00	L-000 A



THE PROPERTY OF THIS DRAWING AND DESIGN IS VESTED IN WSP AND MUST NOT BE COPIED OR REPRODUCED IN ANY WAY WITHOUT THEIR WRITTEN CONSENT CONTAINS ORDNANCE SURVEY DATA® CROWN COPYRIGHT AND DATABASE RIGHT 2017, ENVIRONMENT AGENCY INFORMATION ® ENVIRONMENT AGENCY AND DATABASE RIGHT 2017 BRITISH GEOLOGICAL SURVEY MATERIALS © NERC 2017

534	00	00
	_	_

	KEY:					
				100		
- 6	_		London Boun			
	Ex	istin	g Flood Defer	nces		
	Ma	ax. F	lood Extent fo	or 2100 Epc	och	
F	Propertie	es at	Risk			
	Re	eside	ential			
	 No 	on-R	esidential			
	rather t	han of fla	ints represent individual res ts multiple fla point.	idential un	its. In	đ
A	17/11/17 DATE	RS	FOR INFORM		RS	BV
-			DESCRI	FIION		APP
STAT		DRI	NFORMAT		Y	APP
STAT	FC	Mour Basi T		Basing View, , RG21 4HJ 318 800	_Y	
STAT	FC	Mour Basi T	NFORMAT	Basing View, , RG21 4HJ 318 800	Y	
CLIE	FC	Mour Basi T F	NFORMAT	Basing View, , RG21 4HJ 318 800 5 318 70		
CLIE (FC	Mour Basi T F	NFORMAT	Basing View, , RG21 4HJ 318 800 5 318 70		
CLIE (Mour Basi T F	NFORMAT	Basing View, , RG21 4HJ 318 800 5 318 70		
CLIE (ARCI		Mour Basi T F	NFORMAT	Basing View, , RG21 4HJ 318 800 5 318 70		
CLIE (ARCI	FC NT: CITY C HITECT:	Mour Basii T F DF L	NFORMAT	CION ONL Basing View, RG21 4HJ 318 800 3 318 70 CORPOR/	ATIO	
CLIE (ARCI	FC NT: CITY C HITECT: JECT: ST	Mour Basii T F DF L	NFORMAT	CION ONL Basing View, RG21 4HJ 318 800 3 318 70 CORPOR/	ATIO	
CLIE (ARCI PRO		Mour Basii T F DF L C TRA	NFORMAT	TION ONL Basing View, RG21 4HJ 318 800 318 70 CORPORA CORPORA NDON COD RIS IENT	ATIO K	N F
CLIE (ARCI PRO		Mour Basii T F DF L C TRA	NFORMAT	TION ONL Basing View, RG21 4HJ 318 800 318 70 CORPORA CORPORA NDON COD RIS IENT	ATIO K SK O	N F
CLIE (ARCI PRO		Mour Basii T F DF L C TRA	NFORMAT	CION ONL Basing View, RG21 4HJ 318 800 318 70 CORPORA	ATIO K SK O	N F
CLIE (ARCI PRO	FC NT: CITY C HITECT: JECT: ST E: PROPE FLOOI	Mour Basii F DF L C TRA	NFORMAT	CION ONL Basing View, RG21 4HJ 318 800 318 70 CORPOR/ CORPOR	ATIO K SK O 2100 ED:	F D
CLIE (ARCI PRO		Mour Basii F DF L C TRA	NFORMAT	CION ONL Basing View, RG21 4HJ 318 800 318 70 CORPOR/ CORPOR	ATIO K SK O	F D 7

